BUREAU OF BUSINESS & ECONOMIC RESEARCH

The Art & Science of Data January 13, 2021

Access Census Data (ACS, Economic Census & Microdata) through the New Tool Data.Census.Gov

PREPARED BY UNM BUREAU OF BUSINESS AND ECONOMIC RESEARCH

Suzan Reagan, Sr Program Manager Data Bank sreagan@unm.edu

Census Bureau 101

DATA, Data, and more data!

Agenda:

- Decennial Census
 - Just a little background
 - Census 2020 data update

More than JUST Decennial Census

- Census data basics
- Census Geographies
- Census Products
- Hands on Data.Census.Gov
 - Basics on the search
 - How to select All Tribal Areas within New Mexico



About the US Census Bureau



1790 First Census count

Mandated by the U. S. Constitution to count the population every 10 years to apportion seats in the U.S. House of Representatives.



Both George Washington and Thomas Jefferson expressed skepticism over the final count, expecting a number that exceeded the 3.9 million inhabitants counted in the census.



2020 Census Update

Data not expected to be released until February.

P.L. 94-171 Redistricting Data

Products available will be:

- P1-Race
- P2-Race for voting age
- P3 Hispanic and Race
- P4 Hispanic and Race voting age
- H1 Occupancy Status Housing
- P5 Group Quarters Pop

This is different as it is a 1 time release will all geographies

These files are sent to Governors, legislative leadership and Redistricting Commissions if they exist. Then released publicly in data.census.gov



More than just the decennial census

Census Bureau Products - Programs

- Decennial Census
- American Community Survey
- Small Area Income and Poverty Estimates
- Census Population Estimates
- Economic Census
- Survey of Business Owners
- Nonemployer Statistics
- Economic Indicators
 - (Several surveys, construction, manufacturing etc.)
- Census of Governments
- Survey of Income and Program participation
- Annual Survey of Schools System Finances
- Current Population Survey



Demographic

Age Sex Race Hispanic Origin Rel. to Householder

Social

Marital Status/History Fertility Ancestry Disability Grandparents as Caregivers Place of Birth Citizenship Year of Entry Language Spoken at Home Educational Attainment School Enrollment Residence 1 Year Ago Veteran Status Period of Military Service VA Service-Connected Disability


Economic

Income Food Stamp Benefit Labor Force Status Industry

Occupation Class of Worker Place of Work Journey to Work Work Status Last Year Vehicles Available Health Ins. Coverage Housing

Year Built Units in Structure Year Moved into Unit Room Bedrooms

Kitchen Facilities Plumbing Facilities House Heating Fuel Telephone Serv. Available Farm Residence Tenure (Owner/Renter) Housing Value Rent Monthly Owner Costs





With a decennial census you can only change questions every ten years. With ACS they can modify/add/delete questions more easily. Leads to consistency issues over time.

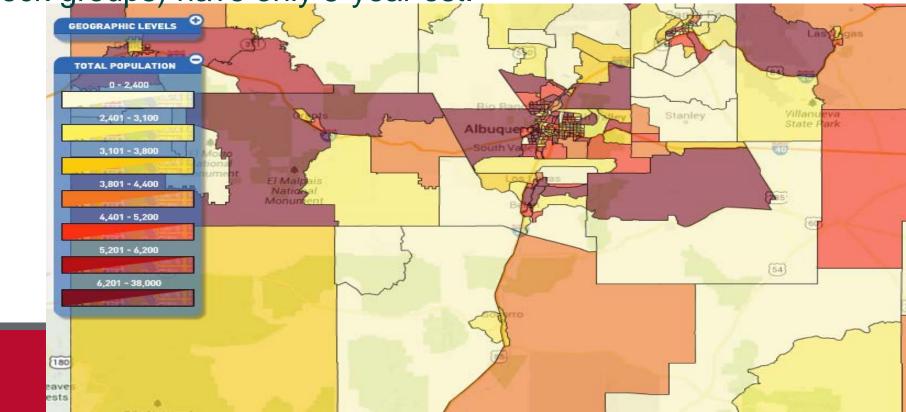
ACS Geography and Time

•Areas of 65,000 or more have 1-yr and 5-yr est.

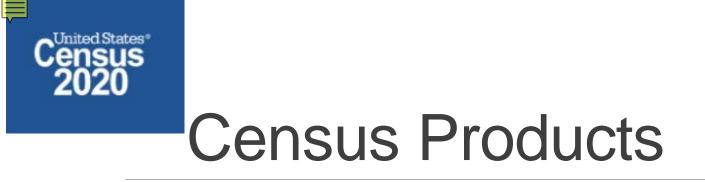
•Areas of 20,000 or more have 5-year est.

•Most Counties in NM only have 5-year est.


•Census tracts (and block groups) have only 5-year est.







- Data Profiles (start with these to find statistics: table ID starts with 'DP')
- Comparison profiles (across years: table ID starts with 'C')
- Selected population profile tables (race, ethnic, ancestry, tribal groups: table ID start with 'S'.
- Subject tables (also start with 'S')
- Detailed tables (2020 will see fewer tables)
- Public use microdata sample file (40% sample of ACS file, create crosstabs)





How to find more information on ACS

https://www.census.gov/programs-surveys/acs Most important is the list of tables under:

Technical Documentation

- Code Lists, Definitions, and Accuracy
 - Table Shells and Table List

2019 ACS Table List

https://www2.census.gov/programs-surveys/acs/tech_docs/table_shells/table_lists/2019_DataProductList.xlsx



Data Access

data.census.gov

Feel free to do Hands on with me.

Tutorials are available at census.gov/academy

The rest of the slide show is to provide some simple assistance for you when if you want to review stuff.





Explore Census Data

The Census Bureau is the leading source of quality data about the nation's people and economy.

Q Find Tables, Maps, and more	·	SEARCH
--------------------------------------	---	--------

Advanced Search ③ Help 🖵 Feedback

		•			
and 1.5		1.001/00148			
10000					
10. 100.0 Hor Post	ACS OCHOORAPHED AND ROUSING SETMATES Destinant installantation (m. 12) Brown (m. 1981) (M. 1931)				101000-001
			-		The state of the
ara-111					
THE REAL POST	17 Northeastellar	100.000		10.7071	
Starting of the second second second	-	10000.000		400	401
	Terrate Contraction	10107-001		100	401
	10 00 000 at \$1000.00		1000	-	-
and the second second	Table Table -	10000110		100	471
	To American	100.041	100,000	100	407
	W-7 88	0.000000			
CONTRACTOR OF TAXABLE PARTY.	8-7 mil	1.000.000			4.01
	3-3 m	249489	~12.48	171	401
and a second second second second	21-17 tap	******	~78.85	100	
	Wolf and	11.07.000	1000		1000

Tables

Check out our new table display which allows you to dynamically add geographies, topics, or any applicable filters. You can reorder, pin, and hide columns all with simple drag and drop functionality. Tab through different tables to make sure you found the right one, customize it, and then download multiple vintages of it quickly. If you don't



Simple search "New Mexico Population"

	Q new mexico population		× SEARCH	
ALL TABLES MAPS PAGES About 4,768 results Filter EXPLORE DATA		EXPLO		Note: Tables, Maps Pages. On the side is the Profile
2,096,829 Total Population Source 2019 American Community Survey 1-Year https://www.census.gov/programs-surveys/acs/		New 121,2 squa	W Mexico Profile Mexico has a total area of 69.4 square miles, including 291.7 re miles of water, making it the 5th- st state by area.	Click on "TABLES"
Tables	14750	Relat	ed Searches	at the top right
Survey/Program: American Community Survey Years: 2019,2018,2017,2016,2015,2014,2013,2012			kico Business and Economy kico Education	
TOTAL POPULATION Survey/Program: American Community Survey Years: 2019,2018,2017,2016,2015,2014,2013,2012	2,2011,2010 Table: B01003	New Me	tico Employment tico Families and Living Arrangements tico Government	
TOTAL POPULATION Survey/Program: Decennial Census Years: 2010 Table: P1		New Me	cico Health cico Housing cico Income and Poverty	
ACE AND CEV		New Me	kico Populations and People	

New Mexico Race and Ethnicity

AGE AND SEX Survey/Program: American Community Survey Table: S0101 Table: S0101



Table lists – 2,125 for NM

Ē

N/M

BUREAU OF BUSINESS & ECONOMIC RESEARCI

	Q new mexico population			×	SEARCH
ALL TABLES MAPS PAGES	ACS DEMOGRAPHIC AND HOUSIN Survey/Program: American Community Surve TableID: DP05		CS 1-Year Estimates Data Profiles	CUSTOMIZ	E TABLE
2125 Results FILTER DOWNLOAD	Tableld: DP05				
ACS DEMOGRAPHIC AND HOUSING		New Mexico			
ESTIMATES	Label	Estimate	Margin of Error	Percen	t
Survey/Program: American Community Survey Years:	✓ SEX AND AGE				^
2019,2018,2017,2016,2015,2014,2013,2012,2011,2010 Table: DP05	✓ Total population	2,096,829	*****	2,096,829)
	Male	1,036,708	±3,586	49.4%	
TOTAL POPULATION	Female	1,060,121	±3,586	50.6%	
Survey/Program: American Community Survey Years: 2019,2018,2017,2016,2015,2014,2013,2012,2011,2010	Sex ratio (males per 100 females)	97.8	±0.7	(X))
	Under 5 years	116,978	±1,500	5.6%	5
	5 to 9 years	130,751	±6,064	6.2%	5
TOTAL POPULATION	10 to 14 years	146,207	±5,678	7.0%	5
Survey/Program: Decennial Census	15 to 19 years	139,186	±3,826	6.6%	5
Table: P1	20 to 24 years	137,719	±3,834	6.6%	5
	25 to 34 years	278,627	±4,322	13.3%	5
	35 to 44 years	261,847	±4,320	12.5%	5
Years:	45 to 54 years	235,075	±3,383	11.2%	5
Table: S0101	55 to 59 years	132,366	±4,303	6.3%	5
	60 to 64 years	140,343	±4,528	6.7%	5
POPULATION BY SEX	65 to 74 years	224,011	±2,463	10.7%	
Send Feedback	75 to 84 years	113,221	±3,199	5.4%	
Years: 2019,2018,2017,2016,2015,2014,2013,2012,2011,2010 Table: B01003 TOTAL POPULATION Survey/Program: Decennial Census Years: 2010 Table: P1 AGE AND SEX Survey/Program: American Community Survey Years: 2019,2018,2017,2016,2015,2014,2013,2012,2011,2010 Table: S0101 POPULATION BY SEX Survey/Program: American Community Survey $\sim 116,2015,2014$	·	4			•

Note the options on the tool

Ę

		New Mexico New Mexico SEX AND AGE Margin of Error Perced SEX AND AGE 1036,708 ±3,586 449. Total population 2,096,829 ***** 2,096,8 Male 1,036,708 ±3,586 449. Female 1,060,121 ±3,586 50. Sex ratio (males per 100 females) 97.8 ±0.7 10.7 10.7 Under 5 years 116,978 ±0.71 ±1,500 55. S to 9 years 130,751 ±6,064 64. 10 to 14 years 139,186 ±3,826 64. 20 to 24 years 139,186 ±3,824 64. 25 to 34 years 278,627 ±4,320 13. 35 to 44 years 261,847 ±4,320 13. 45 to 54 years 235,075 ±3,838 11.			
	ALL TABLES MAPS PAGES	Survey/Program: American Community Survey		CS 1-Year Estimates Data Profiles	CUSTOMIZE TABLE
			New Mexico		
	ACS DEMOGRAPHIC AND HOUSING Estimates	Label	Estimate	Margin of Error	Percent
	Survey/Program: American Community Survey Years:	Y SEX AND AGE			🔺 🚾
	2019,2018,2017,2016,2015,2014,2013,2012,2011,2010 Table: DP05	✓ Total population	2,096,829	*****	2,096,829 49.4% 50.6% (X)
	lable. DF05	Male	1,036,708	±3,586	49.4%
	TOTAL POPULATION	Female	1,060,121	±3,586	50.6%
	Survey/Program: American Community Survey Years:	Sex ratio (males per 100 females)	97.8	±0.7	(X) (X)
	2019,2018,2017,2016,2015,2014,2013,2012,2011,2010 Table: B01003	Under 5 years	116,978	±1,500	5.6%
		5 to 9 years	130,751	±6,064	6.2%
	TOTAL POPULATION	10 to 14 years	146,207	±5,678	7.0%
	Survey/Program: Decennial Census Years: 2010	15 to 19 years	139,186	±3,826	6.6%
	Table: P1	20 to 24 years	137,719	±3,834	6.6%
	AGE AND SEX	25 to 34 years	278,627	±4,322	13.3%
	Survey/Program: American Community Survey	35 to 44 years	261,847	±4,320	12.5%
	Years: 2019,2018,2017,2016,2015,2014,2013,2012,2011,2010	45 to 54 years	235,075	±3,383	11.2%
	Table: S0101	55 to 59 years	132,366	±4,303	6.3%
	POPULATION BY SEX	60 to 64 years	140,343	±4,528	6.7%
1	Survey/Program: American Community Survey	65 to 74 years	224,011	±2,463	10.7%
USINESS	Send Feedback (Census.gov) 116,2015,2014	75 to 84 years	113,221	±3,199	5.4%
RESEARCH		, ∢	•		• • • •

How to select all American Indian Areas with in NM

Explore Census Data	× +	- 0
← → C 🔒 data.	census.gov/cedsci/	★ 🛛 🧑 🛛 🏀 Pau
Apps - Code::Blocks	🔗 NM Department of 🚾 LASER 👩 Sunflower Bedsprea	» Other boo

Explore Census Data

The Census Bureau is the leading source of quality data about the nation's people and economy.

Q I'm looking for ... Advanced Search







Q Search

// Search / Advanced Search

Advanced Search

Table ID (e.g., DP05)

Narrow search with filters

FIND A FILTER

cedsci.feedback@census.gov

& ECONOMIC RESEARCH

e.g. 336111 - Automobile Manufacturing

BROWSE FILTERS	
Topics	
Geography	
Years	
Surveys	
Codes	
Send Feedback	



Q

SEARCH

Step 3: Next slide on the "Show Summary Levels"

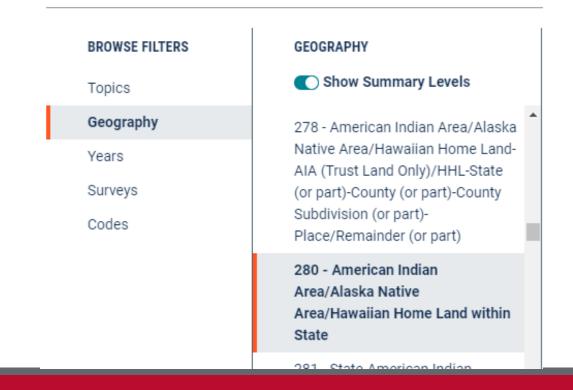




Step 4: Scroll down and select "280- American Indian Area/Alaska Native Area/Hawaiian Home Land within State."

FIND A FILTER

e.g. 336111 - Automobile Manufacturing





Step 5: In the next column Select New Mexico

BROWSE FILTERS	GEOGRAPHY	280 - AMERICAN INDIAN AREA 🔍
Topics	Show Summary Levels	IVIISSUUT
Geography	278 - American Indian Area/Alaska	Montana
	Native Area/Hawaiian Home Land-	Nebraska
Years	AIA (Trust Land Only)/HHL-State	Nevada
Surveys	(or part)-County (or part)-County	New Hampshire
odes	Subdivision (or part)- Place/Remainder (or part)	
		New Jersey
	280 - American Indian Area/Alaska Native	New Mexico
	Area/Hawaiian Home Land within	New York
	State	North Carolina
	281 - State-American Indian Area/Alaska Native Area/Hawaijan	North Dakota



Step 6: In the last column check "All AIA/ANA/HHL in New Mexico."

FIND A FILTER

e.g. 336111 - Automobile Manufacturing

BROWSE FILTERS	GEOGRAPHY	280 - AMERICAN INDIAN AREA	Q			.
Topics	Show Summary Levels	MISSOUT	*		All AIA/ANA/HHL in New Mexico	•
Geography	278 - American Indian Area/Alaska	Montana		-	Acoma Pueblo and Off-	
Years	Native Area/Hawaiian Home Land-	Nebraska			Reservation Trust Land, NM; New	
	AIA (Trust Land Only)/HHL-State	Nevada			Mexico	
Surveys	(or part)-County (or part)-County Subdivision (or part)-	New Hampshire			Cochiti Pueblo, NM; New Mexico	
Codes	Place/Remainder (or part)	New Jersey			Fort Sill Apache Indian	
	280 - American Indian Area/Alaska Native Area/Hawaiian Home Land within	New Mexico			Reservation, NM; New Mexico	
		New York			Isleta Pueblo, NM; New Mexico	
	State	North Carolina	- 1		Jemez Pueblo, NM; New Mexico	
	281 - State-American Indian		- 1		Jicarilla Apache Nation	
	Area/Alaska Native Area/Hawaiian	an North Dakota	- 1		Reservation and Off-Reservation	
	Home Land-Tribal Subdivision/Remainder (or part) 282 - State-American Indian Area/Alaska Native Area/Hawaiian Home Land-County (or part)	Ohio	- 1		Trust Land, NM; New Mexico	
		Oklahoma			Jicarilla Apache Reservation, NM; New Mexico	
		Oregon				
		Pennsylvania			Laguna Pueblo and Off- Reservation Trust Land, NM; New	
-	· · · · · · · · · · · · · · · · · · ·	Fernisylvania	-		Mevico	-

nd Feedback 🛛 🛞 dsci.feedback@census.gov Q



Thank You!

Suzan Reagan Office Phone: 505.277.3038 Home Phone: 505.256.9408 Email: sreagan@unm.edu

CONTACT US TODAY

WEBSITE: BBER@UNM.EDU PHONE: 505.277.8300 EMAIL: BBER@UNM.EDU SOCIAL MEDIA: @UNMBBER